Lazy J2 Ranch Estates

J2 RANCH ESTATES

Panoramic Vistas In The San Rafael Valley



Stunning Beauty of the Renown SAN RAFAEL VALLEY

LIVE Your Dream

Corporate Retreat – Personal Retreat Retirement Hide-Away – Boutique B&B Glamping Destination – HEMP Cultivation Vineyard – Equestrian Center

Rarely are small parcels available in the Legendary San Rafael Valley. Over 80% of the San Rafael Valley is under Conservation Easement with no building or development of any kind. This makes the three Large Building Envelopes of the J2 RANCH ESTATES extremely valuable.



September Color Along the Santa Cruz River



Rolling Golden Winter Grasslands Blanket the San Rafael Valley

EXCLUSIVE – TROPHY PROPERTY

2 Remaining Parcels FOR SALE

In the San Rafael Valley large ranches pass from generation to generation – unavailable for purchase on the open market. This makes the J2 ESTATES an extraordinary opportunity today and valuable as an investment.



LAZY J2 SOUTH 430 ACRES with a 17.8 ac BUILDING SITE LAZY J2 NORTH 524 ACRES with a 20 ac BUILDING ENVELOPE









Corporate Retreat









Equestrian Property











Retirement Treasure













A Place to **LIVE** and make **MEMORIES**













A Place to Quiet the Mind... Rejuvenate Body and Soul











J2 RANCH ESTATES

for Additional Information & Videos go to...

www.LazyJ2Ranch.com

2 Parcels left:

IDEAL CORPORATE OR PRIVATE RETREAT IN SE ARIZONA

J2 South - 430 ac with 17.8 ac building envelope – House – Corrals – 2 Wells J2 North - 524 ac with 20 ac building envelope in Mature Oak Grove – 1 Well J2 East - 160 ac with well - SOLD

Lazy J2 South – 430 Ac

- 17.8 acre Building Envelope with Existing 1500 Sq. Ft. Home
 - One Bedroom + Guest Alcove Full Bath Fireplace
 - Wrap-around Screen Porch & Ramada
- All Electric Appliances Underground Electric AC & Heat Pump
 - Large attached Workshop/Storage 3 Vehicle Steel Carport
 - Tack Room with Full Bath Hot & Cold Water Flood Lights
 - Mature Trees Lawn Perennial Flowers
 - Timed Sprinkler & Drip Irrigation Systems
 - 50x50 Fenced Vegetable Garden
- One Bedroom Park Model Home Storage Shed & Carport all electric
 - 50 Amp RV Site
 - 2 Working Windmills with Submersible Pumps + Solar Water Storage
 - Extensive Pipe Corrals 5 Fenced Paddocks + 3 Large Pastures
 - Contiguous to USFS Coronado Nat'l Forest

Lazy J2 North – 524 Ac

- Sweeping Panoramas
- 20 Ac Building Site in Mature Oak Grove
 - Magnificent Sweeping Valley Views
 - Working Windmill
 - Dirt Tank Ring Tank and Drinkers
- Contiguous to USFS Coronado Nat'l Forest Unpaved Airstrip – Seasonal use

Property is under Conservation Easement with Arizona Land & Water Trust

Owner will finance with 30% Down Will consider Interest Only at 7% for Five Years Potential Land Sale Leaseback TAX Incentive Option

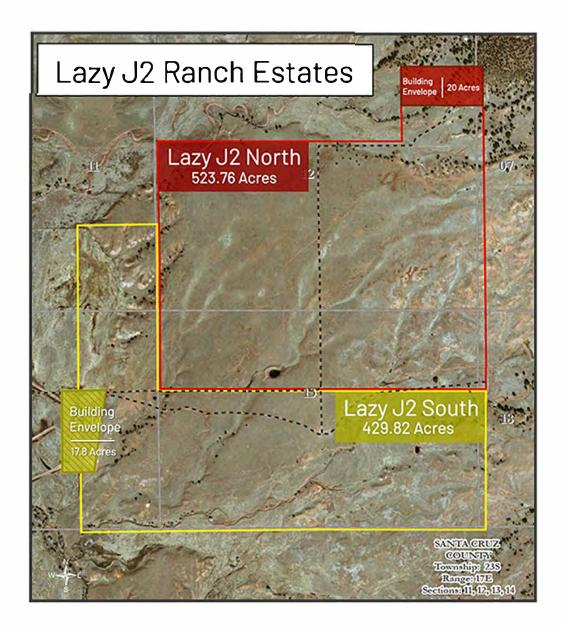
Owner: Sidney Spencer 520 841-2420 – <u>Sidney@Dakotacom.net</u> FIRST UNITED REALTY - Ranch Broker: Marty Ryan 520 429-0746 – <u>Marty@MartyLRyan.com</u>







Lazy J2 Ranch Offering Property Split



Lazy J2 North - 523.76 Ac

- Sweeping Panoramas
- 20 Acre Building Site
- Mature Oak Grove
- Gorgeous Valley Views
- Working Windmill
- Ring Tank and Drinkers
- Contiguous to USFS Coronado National Forest
- Unpaved Airstrip Seasonal use

Lazy J2 South - 429.82 Ac

- 1500 Sq. Ft. One Bedroom Home
- 17.8 Acre Building Site
- Guest Alcove FullBath Fireplace
- Wrap around screen porch & ramada
- Electric Appliances AC & Heat Pump
- Satellite WiFi Cable TV
- Caretaker One Bedroom Park Model
- Carport Storage Washer Dryer
- 2 Working Windmills & Drinkers

Lazy J2 South – Includes HOME – FARM – PONS Pastures





Lazy J2 North – AIRPLANE – APACHE – PICNIC TRAP Pastures



Lazy J2 South - 430 Acres

Includes HOME – FARM – PONS Pastures



• 1500 Sq. Ft. Home

- One Bedroom + Guest Room Full Bath Fireplace
 - Wrap-Around Screen Porch & Shade Ramada
- Underground Electric Satellite Wi-Fi Multiple Phone Lines Multiple Cell Services Available














































Lazy J2 North – Includes AIRPLANE – APACHE – PICNIC TRAP Pastures

Sweeping Panoramas - 20 Ac Building Site in Mature Oak Grove - Magnificent Valley Views Working Windmill - Contiguous to USFS Coronado Nat'l Forest Unpaved Airstrip – Seasonal Use Only

















LAZY J2 Ranch Estates



Seasonal rain brings out the wildflowers



A haven for Hikers, Mountain Biking, Bird Watching, Photography, Artists of all mediums and clearly an equestrian dream.

Softly rolling native grasses sweep the landscape. The San Rafael is one of the last intact short grass prairies left in America.

It provides one of the last intact watersheds that feeds the headwaters of the Santa Cruz River.

Conservation easements protect these vistas in perpetuity while offering 2 large building envelopes of 17.8 and 20 acres.





LAZY J2 Ranch Estates



The Audubon Society has named the San Rafael Valley as a prime bird watching location



There are 17 threatened and endangered species in the San Rafael in balance with man & nature





CLIMATE

Lazy J2 Ranch Estates lies at 5000 feet elevation, offering the best annual climate in the state of Arizona. Spectacular sunsets and sunrises grace the San Rafael with magnificent cloud formations and a canopy of color. Rainstorms bring lightning displays that are breathtakingly beautiful.

There are four distinct seasons in the San Rafael Valley. The emerald green of summer and sweeping golden grasses of winter are punctuated with scarlet fall leaves and a carpet of spring wildflowers.

Generally, summers are mild and winters are cool. Monsoon season runs from July through September with approximately 17-20" of annual rainfall. Summer daytime temperatures are in the low 90s, normally 10-15 degrees cooler than Tucson.

Winter daytime highs average 60+ degrees. Winter storms bring rain and occasionally a rare snowfall, which typically accumulates to 3-4" and stays on the ground only a few days.

The Valley is a microenvironment with its own unique weather patterns and temperatures.













PATAGONIA, ARIZONA

Best of Small Town America 30 Minutes away from J2 ESTATES

Fresh Organic Produce at RED MOUNTAIN FOODS – PATAGONIA MARKET – GATHERING GROUNDS – WAGON WHEEL SALOON PATAGONIA GAS – STAGE STOP HOTEL – US POST OFFICE – EXCELLENT PUBLIC & PRIVATE SCHOOLS







AUDOBON SOCIETY's Renown Birding Destination





Great Fishing PARKER LAKE – And Boating PATAGONIA LAKE – 45 Minutes from J2 ESTATES

Patagonia – Gateway to the ARIZONA TRAIL

Great Hiking and Riding



Sonoita & Elgin - ARIZONA WINE COUNTRY 30 Minutes from the Property



Santa Cruz County Fair





LOCAL ANNUAL EVENTS in SONOITA Sonoita Quarter Horse Races

Labor Day Rodeo





CORONADO NATIONAL FOREST

HISTORY





Tombstone







Buffalo Soldiers

San Xavier





TUCSON ARIZONA - UofA - World Class Medical - Museums - Art - Canyon Ranch - Historical - Multi Cultural - 70 Miles from J2 ESTATES

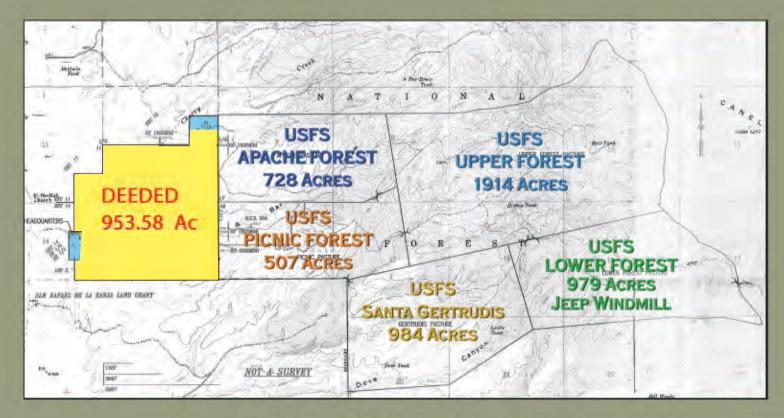




The magnificent SAN RAFAEL VALLEY lies at 5000' feet. Nestled within a ring of blue and purple mountain ranges it offers mild summers, abundant rain, towering cottonwoods, meandering riverbeds, sweeping vistas, and unparalleled pristine privacy.



The Emerald Green of Monsoon, and the Gold of Winter 30 minute drive from Patagonia, Arizona



LAZY J2 RANCH SAN RAFAEL VALLEY

PATAGONIA, ARIZONA



LOCATION

The San Rafael Valley is 90 miles southeast of Tucson Arizona 17 miles east/southeast of Patagonia 29 miles due south of Sonoita 45 miles east/northeast of Nogales – Santa Cruz County Seat

International Airports: NOGALES 45 minutes TUCSON 1.5 hours

Hospitals: Sierra Vista 1 hour – Nogales 45 minutes – Tucson 1.5 hours – Patagonia Clinic 30 minutes

Schools in Patagonia: Montessori – Elementary – Middle & High School

BORDER LIFE

SE Arizona has received media attention related to the US-Mexican Border. The current owner has lived on the property for 25 years, predominately alone. Her sense of well-being is clear as she is retaining 160 ac and will continue to make the valley her home. Interested buyers are welcome to contact her with questions.

DRIVING DIRECTIONS

From Tucson

I-10 east toward El Paso – Exit #281 south to Az Hwy 83 - 25 miles to Sonoita/Patagonia Intersection of Hwy 83 & 82 in Sonoita turn west [right] toward Patagonia - 12 miles

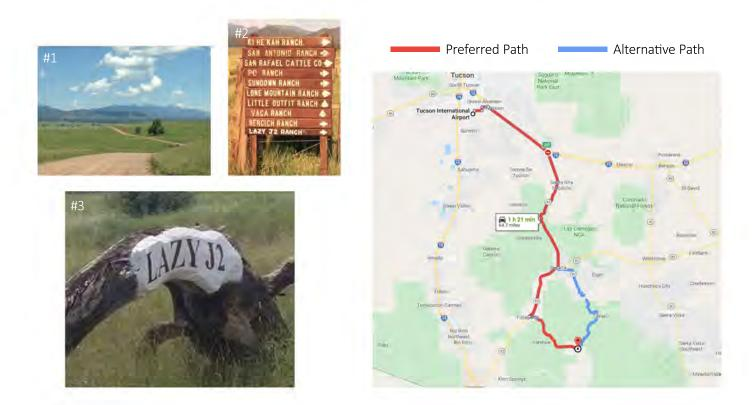
PATAGONIA IS A SPEED TRAP - PAY ATTENTION TO POSTED SPEED LIMITS

Once in township of Patagonia turn left off of Hwy 82 onto Third Avenue...turn left again onto Naugle which will turn into Harshaw Road as you travel east. Remain on paved road for approximately 6 miles. ATTENTION When paved road makes a hard 90 to the left [south] toward Washington Camp-Lochiel-Nogales

YOU GO STRAIGHT ONTO DIRT ROAD TO THE SAN RAFAEL VALLEY do not take paved road south!

You are now on USFS #58, continue east for approximately 10 miles to **[#1]** the crest of the San Rafael Valley. Within 1.5 miles you will see the VACA RANCH corrals on the north side of the road, continue east 1 mile to a "T" with a road heading south toward Lochiel. You will see a sign with ranch names listed **[#2]**.

Take this road south [right] and continue over 2 cattleguards past the KiHeKah and then turn east [left] at the downed oak tree **[#3]** with LAZY J2 RANCH – Home of San Rafael Valley Grass-Fed Beef ...follow road east, cross the Santa Cruz River bed and veer toward the large red barn surrounded by mature cottonwood trees. You have arrived!







Marty Ryan - Ranch Specialist - First United Realty (520) 429-0746 - Marty@MartyLRyan.com